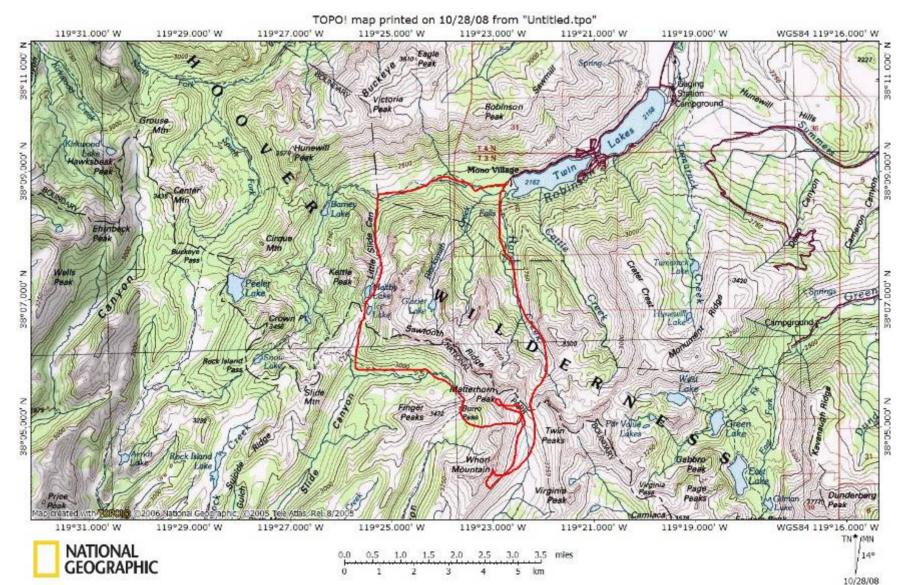

## A Leisurely Circum-Ambulation Around Sawtooth Ridge, Sierra Nevada



## This is our route (clockwise), except for the climbs of Whorl Mountain and Matterhorn Peak (Dave climbed them 8 years ago)

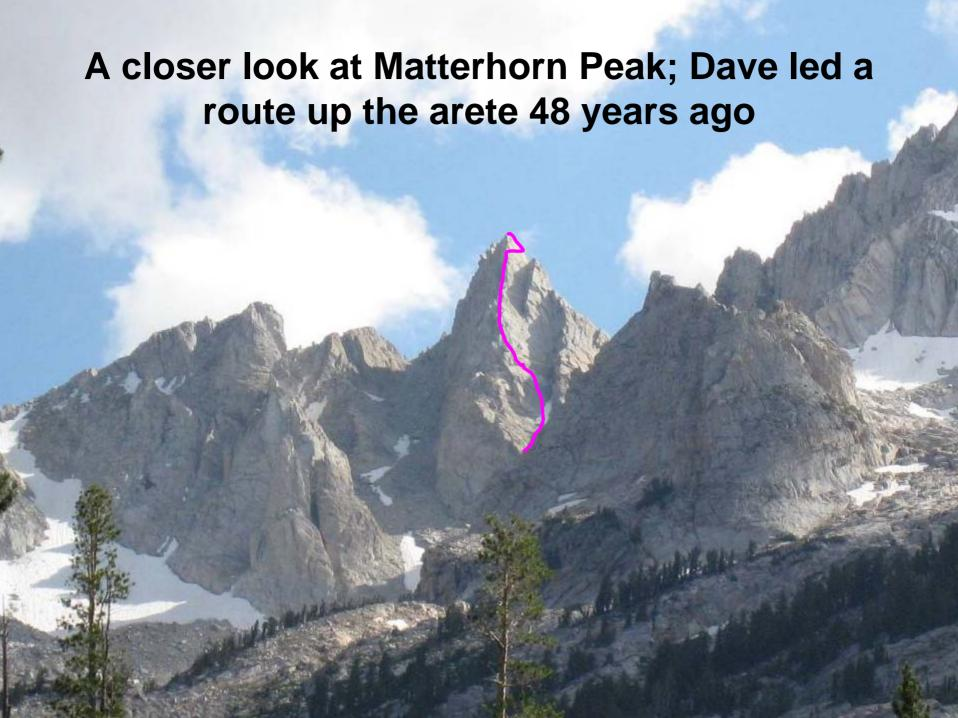
















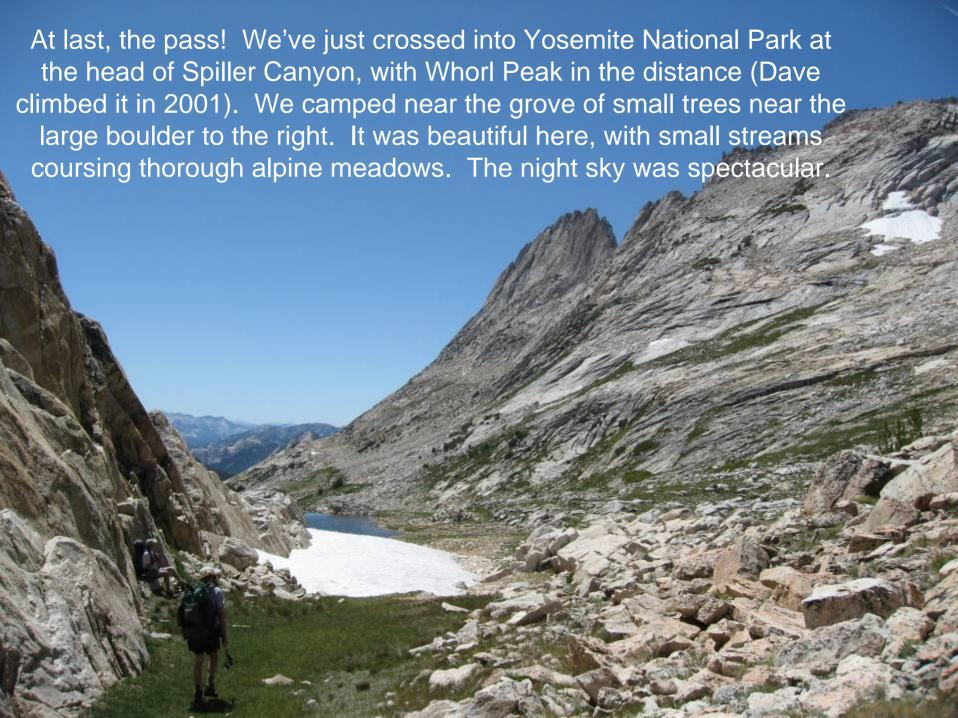


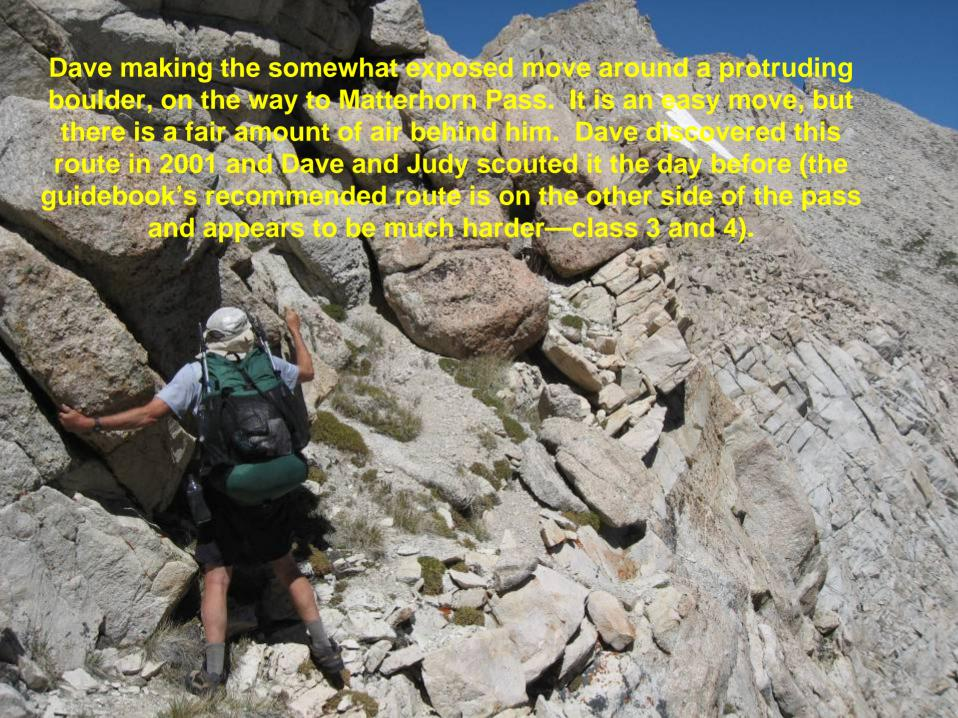


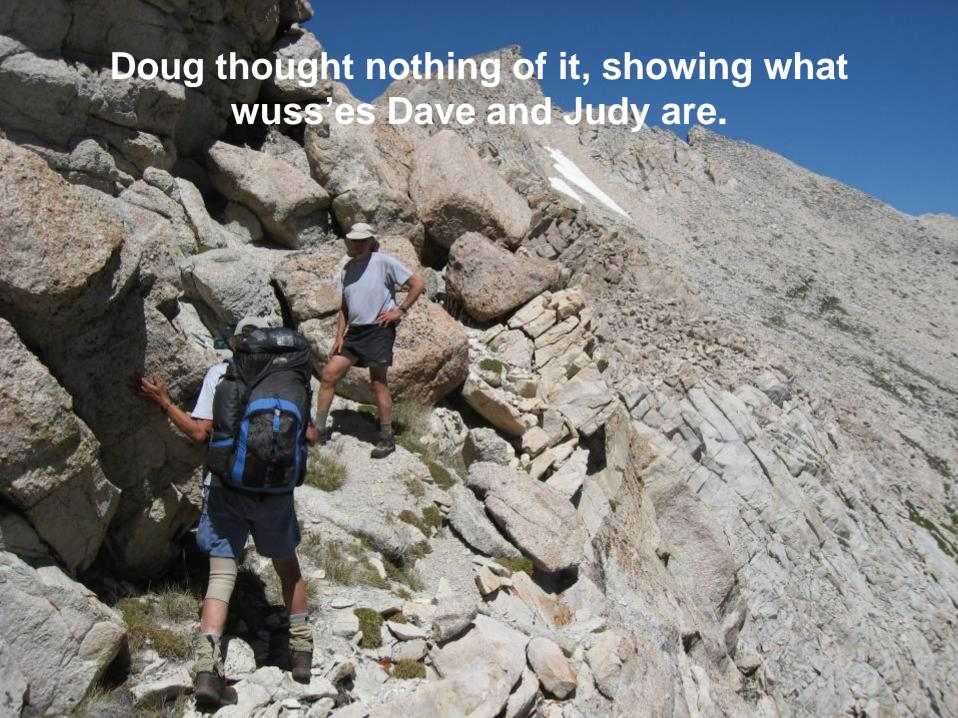






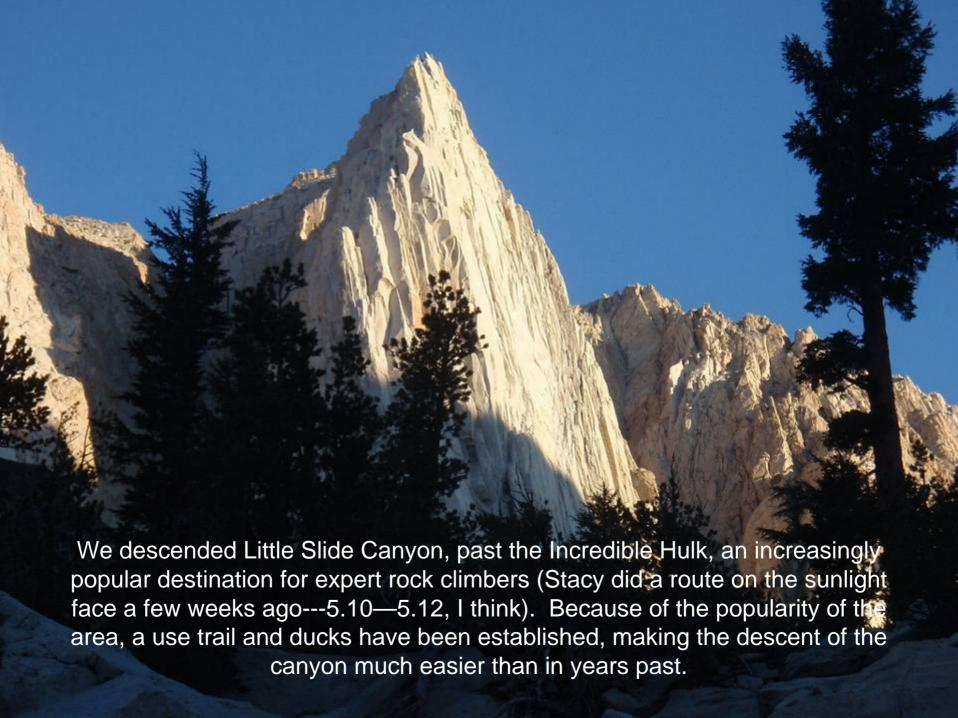









And at this point Judy's camera battery ran out of power, so I will include a few pictures that I stole from the web. I can say that we descended into Matterhorn Canyon, picked up the trail over Burro Pass, and camped above Paiute Creek in Slide Canyon—that proved to be our nicest campground, in a sheltering grove of trees, with beautiful white boulders set into lush green meadows.



Looking down Little Slide Canyon; the Incredible



## Looking up Little Slide Canyon



And after wading Robinson Creek, walking across a beaver dam, and mucking through the beaver-created marsh, we hiked back to the car and drove to Bridgeport for dinner and to our cabins at Mill Creek for showers